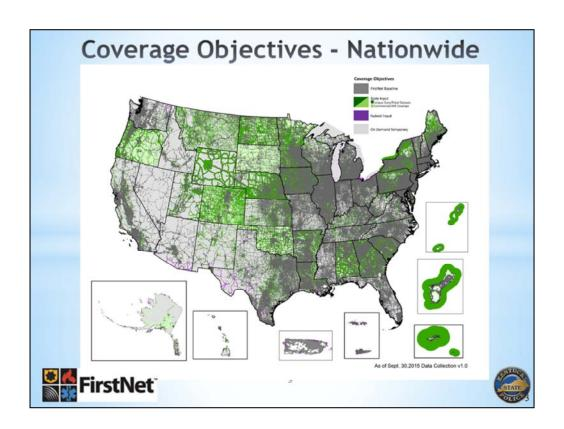


Contents:

- National Coverage Objectives
- State Coverage Objectives
- ** Please review the notes located in the "notes" section of each slide .







Slide 3: Nationwide coverage objectives that were included with the FirstNet RFP.

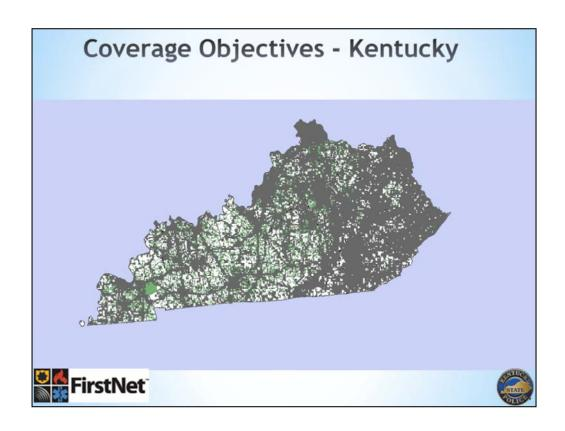
Legend:

Dark Gray – FirstNet Baseline Coverage

Green – State Input (either additional desired NPSBN coverage (dark green), or commercial coverage (light green))

Purple – Input from Federal agencies

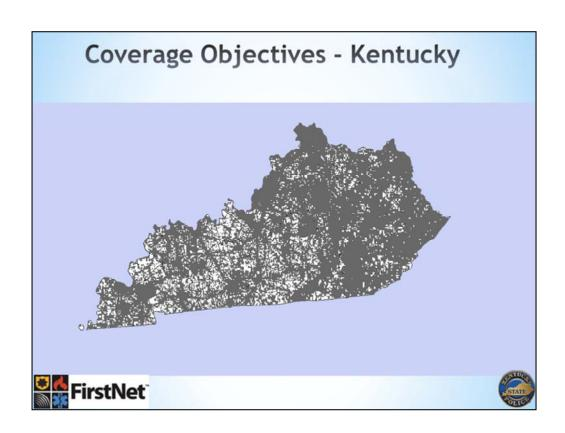
Light Gray – Areas targeted for "on-demand coverage"



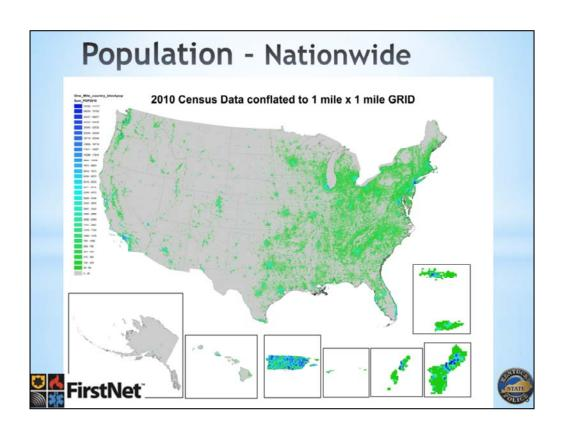
Slide 4: Commonwealth Coverage Objectives -- Provided to FirstNet and included in the RFP:

Dark Gray = FirstNet Baseline Coverage

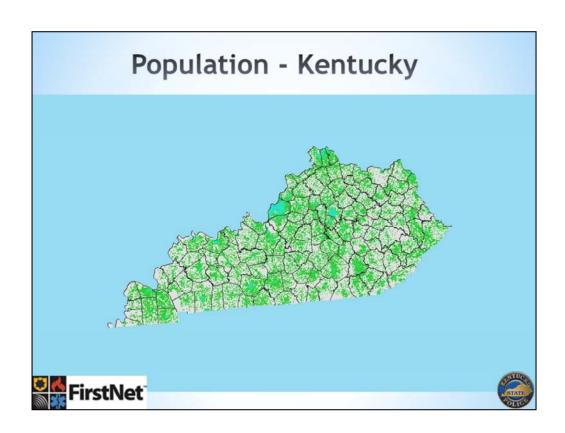
Green = Specific input by the Commonwealth



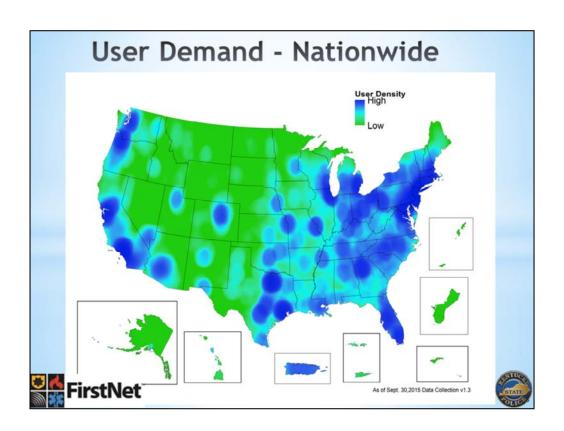
Slide 5: Commonwealth combined coverage objectives including *FirstNet Baseline Coverage and *Input by the Commonwealth (all as Gray)



Slide 6: A nationwide view of the population density.

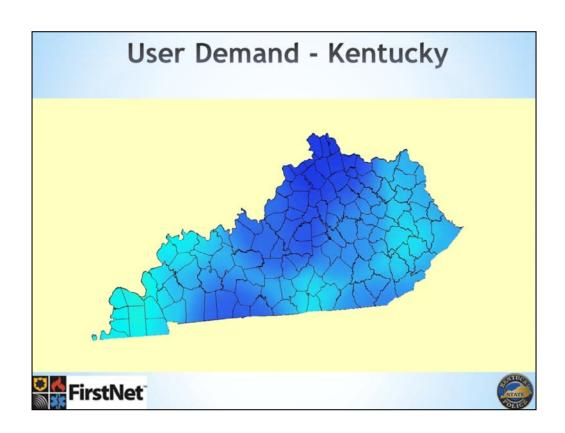


Slide 7: A view of the population density within the Commonwealth



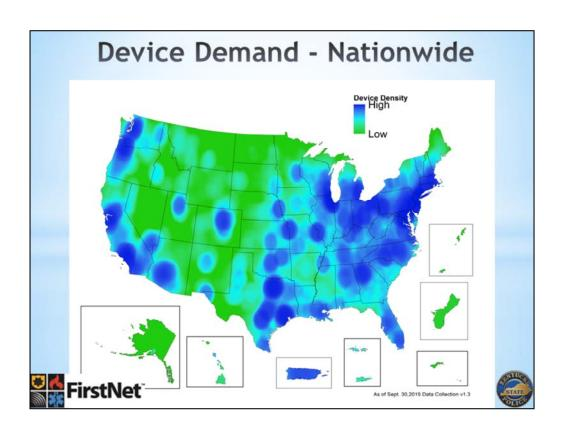
Slide 8: A nationwide view of user demand / user density -- Map based on input from states, territories, tribal nations, and

federal agencies, with FirstNet estimates.

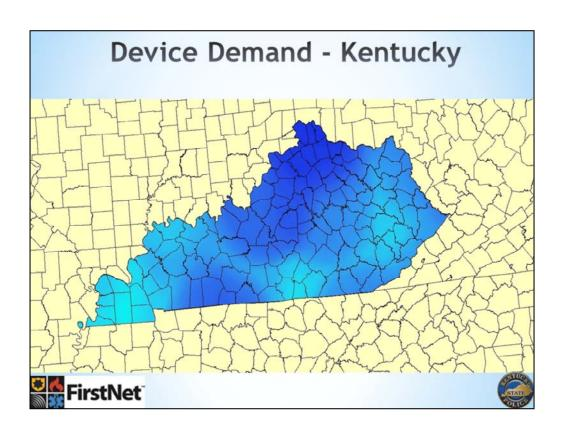


Slide 9: User demand or user density for the Commonwealth. Map based on input from states, territories, tribal nations, and federal agencies,

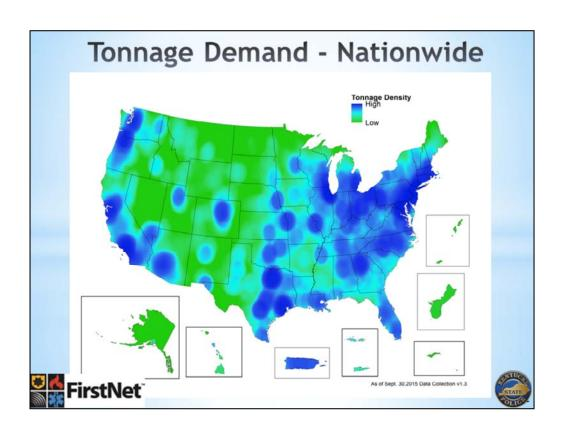
with FirstNet estimates.



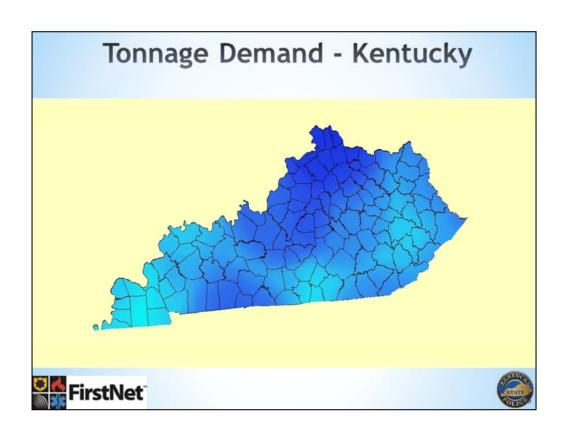
Slide 10: Nationwide view of <u>device</u> demand or device density. Map based on input from states, territories, tribal nations, and federal agencies, with FirstNet estimates.



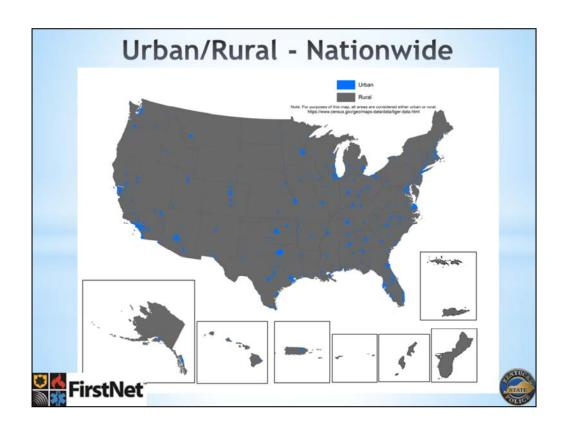
Slide 11: Device demand or device density for the Commonwealth. Map based on input from states, territories, tribal nations, and federal agencies, with FirstNet estimates.



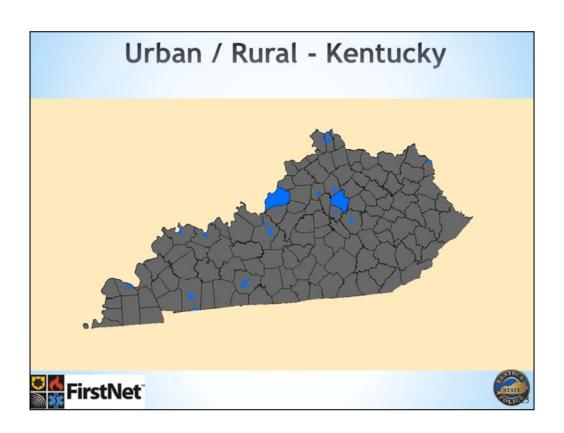
Slide 12: Nationwide view of tonnage or "data demand". Map based on input from states, territories, tribal nations, and federal agencies, with FirstNet estimates.



Slide 13: Tonnage or "data demand" for the Commonwealth. Map based on input from states, territories, tribal nations, and federal agencies, with FirstNet estimates.



Slide 14: Nationwide view of the areas classified as either **urban** or **rural**, from the FirstNet Authority. Definition based on the Rural Electrification Act of 1936.



Slide 15: This is a view of the Commonwealth's areas classified as either urban or rural per the FirstNet definition.

